# Asian Network of Major Cities 21 Joint Project

Training Program:
Support with the formulation of a Comprehensive Plan for public Transport

12.November 2008

#### **Contents**

- Development of Public
   Transportation System In
   Tokyo
  - Development of Public

    Transport Planning In Tokyo

Support with the Formulation of a Comprehensive Plan for Public Transport

# Part I Development of Public Transportation System In Tokyo

November 2008

Bureau of Urban Development Tokyo Metropolitan Government

#### JAPAN in Far East Asia

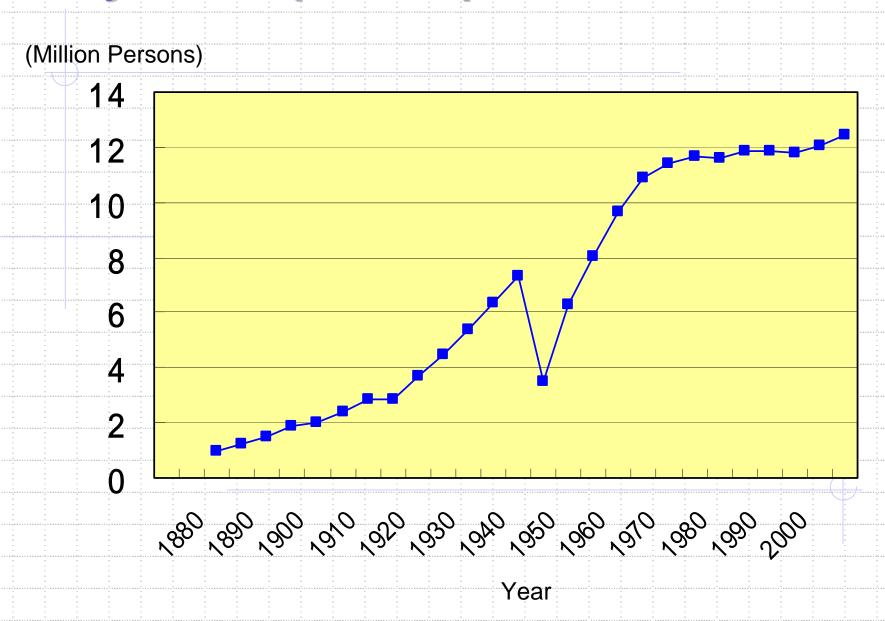


# Comparison of Vietnam, Indonesia and Japan (2006) world development indicators (2006)

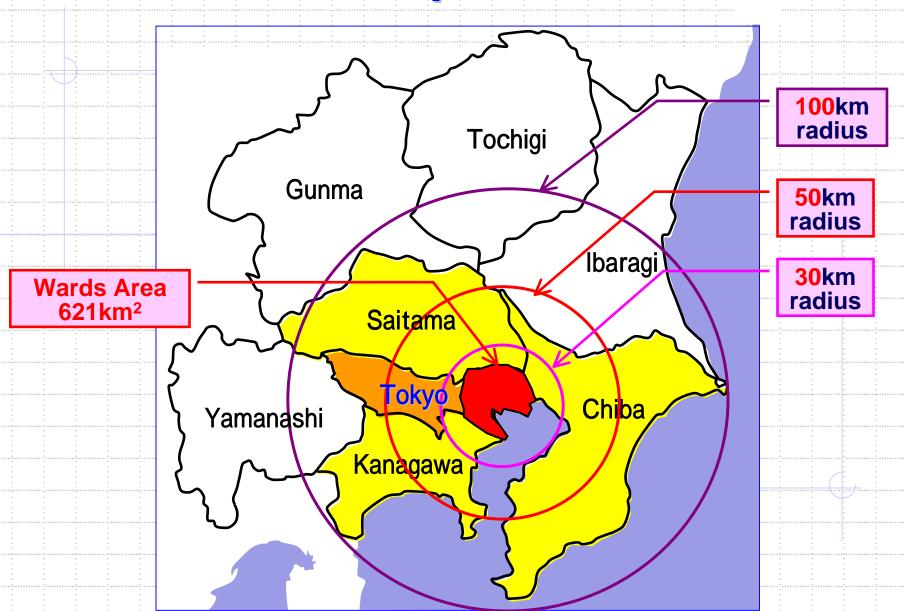
	Vietnam		Indonesia		Japan	
Land area (km2)	329,310	1.0	1,904,570	5.8	377,910	1.1
Population (000)	84,108	1.0	223,041	2.7	127,756	1.5
Density (people/km2)	255	1.0	117	0.5	338	1.3
Railway (km)	2,600	1.0			27,517	10.6
	Hanoi		Jakarta		Tokyo	
Land area (km2)	921	1.0	662	0.7	2187	2.4
Population (000)	3,140	1.0	8,760	2.8	12,710	4.0
Density (people/km2)	3,409	1.0	13,233	3.9	5,812	1.7
Vehicle Ownership	(car) 52	1.0			(car) 255	4.9
(no./1000people)	(M/C) 500	1.0			(M/C) 41	0.1

Note: \* Ratio to Vietnam/Hanoi

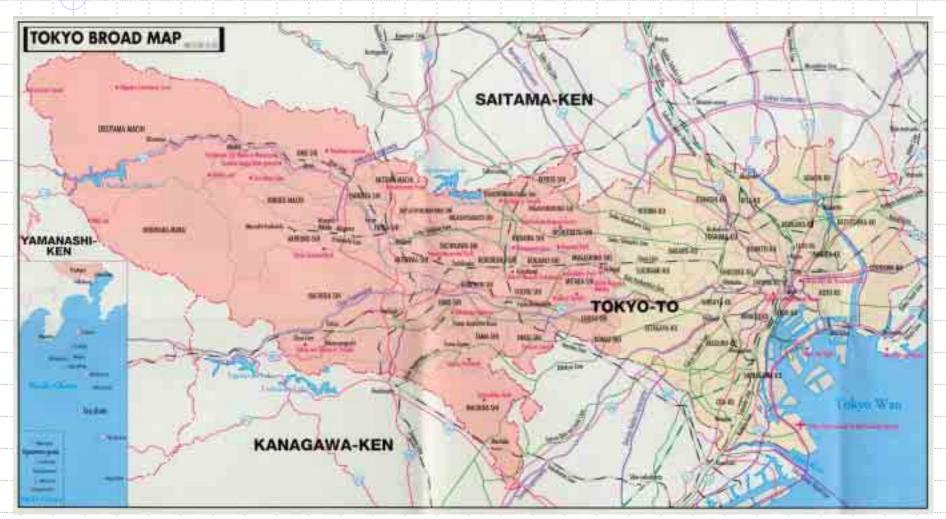
### **Tokyo Metropolis Population Trends**



## The metropolitan area



#### The jurisdictional area of Tokyo Metropolitan Gov.



#### History of Tokyo

#### Edo Era $(1603 \sim 1867)$

in 1590 the first Tokugawa shogun started the construction of his castle town "Edo" (What is now Tokyo)

#### Meiji Era(1868 ~ 1912)

Meiji Restoration. Commence national modernization effort

#### **Taisho Era**(1912 ~ 1926)

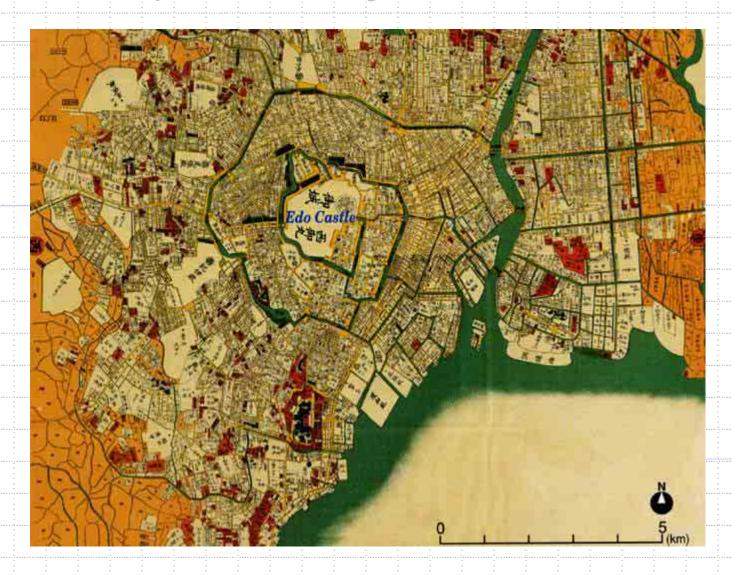
Great Kanto earthquake in 1923

#### **Showa Era(1926 ~ 1989)**


1939 ~ 45 World War

1964 Tokyo olympics

### Map of Edo(Tokyo) in 1850s

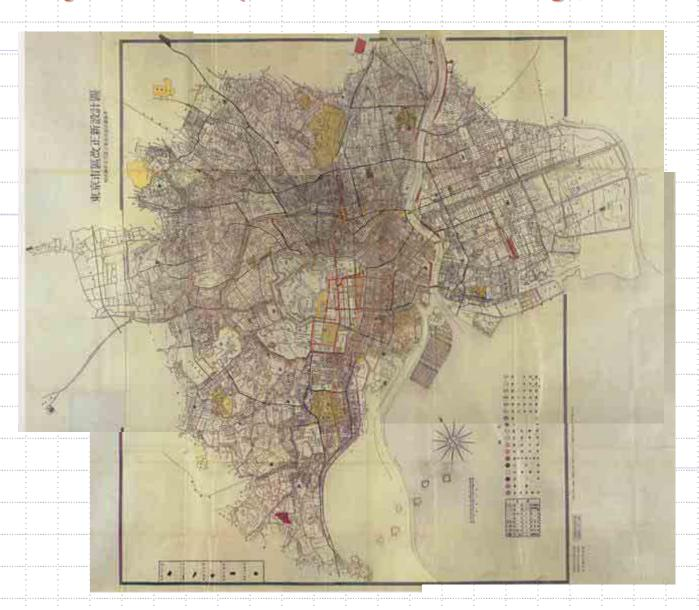


### Scenery of a street of the Meiji era






#### City Ward Improvement Planning (1903)



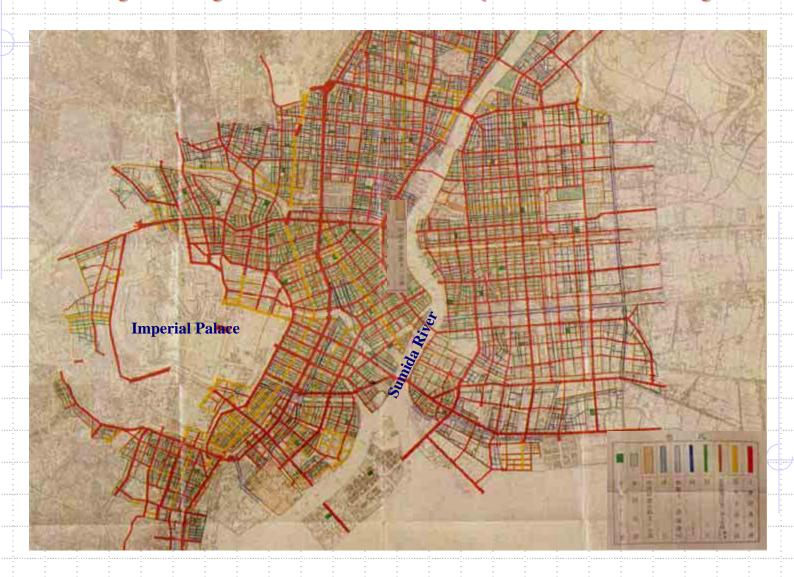
#### A road and streetcars of the Meiji Era




### The Great Kanto Earthquake (1923)




#### The Tokyo City Plan for earthquake recovery (1923)



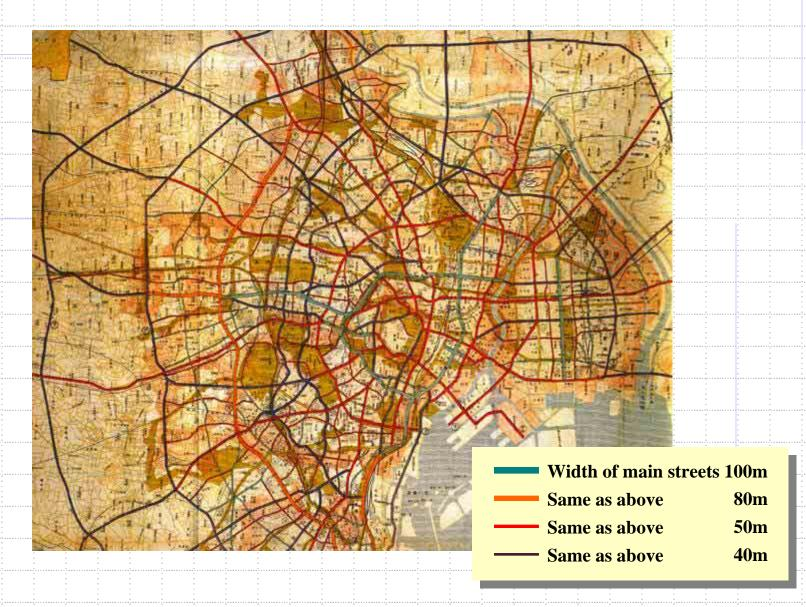
#### The road with a disaster recovery plan



#### The town area by war damage



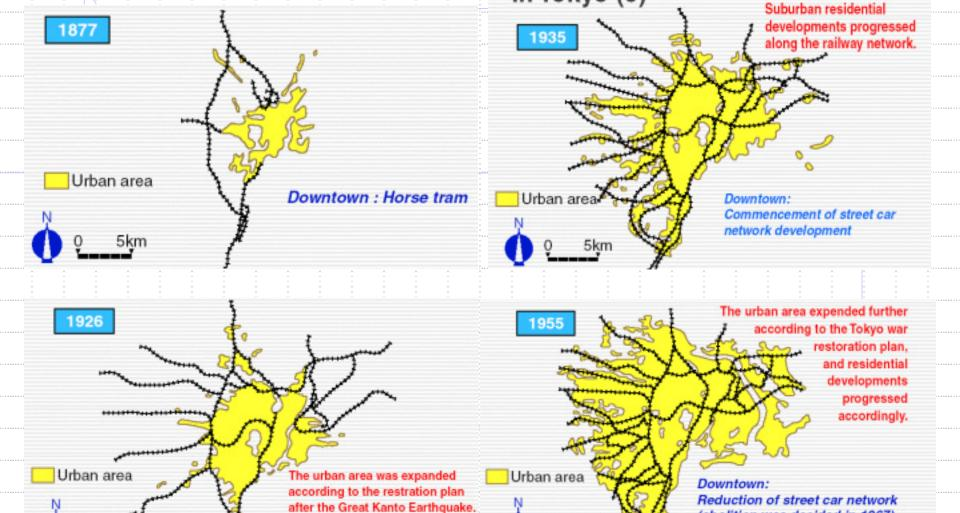
### The Tokyo City Plan for post war recovery(1946)



# Traffic congestion increases in central Tokyo around (1960s)



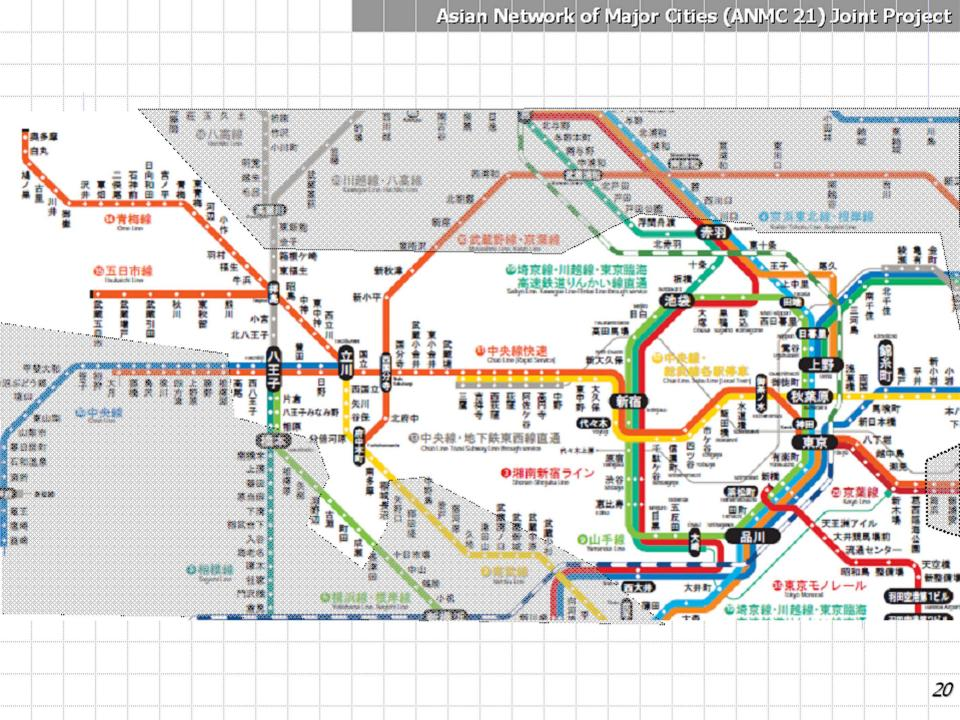
#### Development of railway network expand urban area



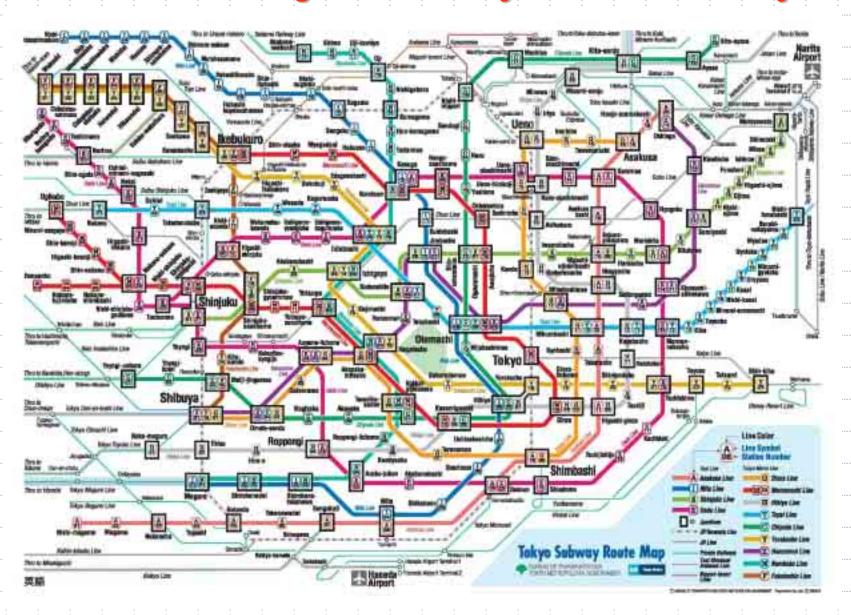
Private railway lines were begun

constructing at this period.

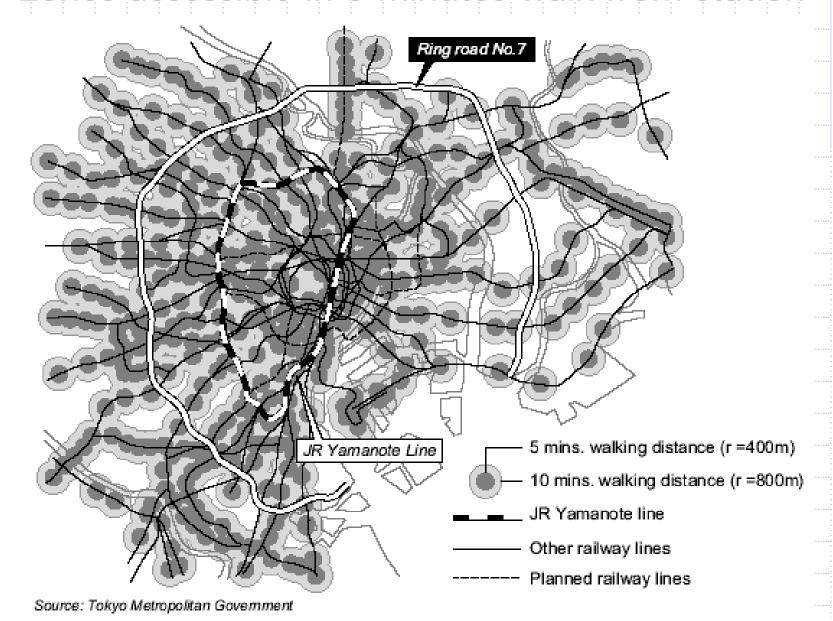
(abolition was decided in 1967)



#### Metro and regional railway network in Tokyo



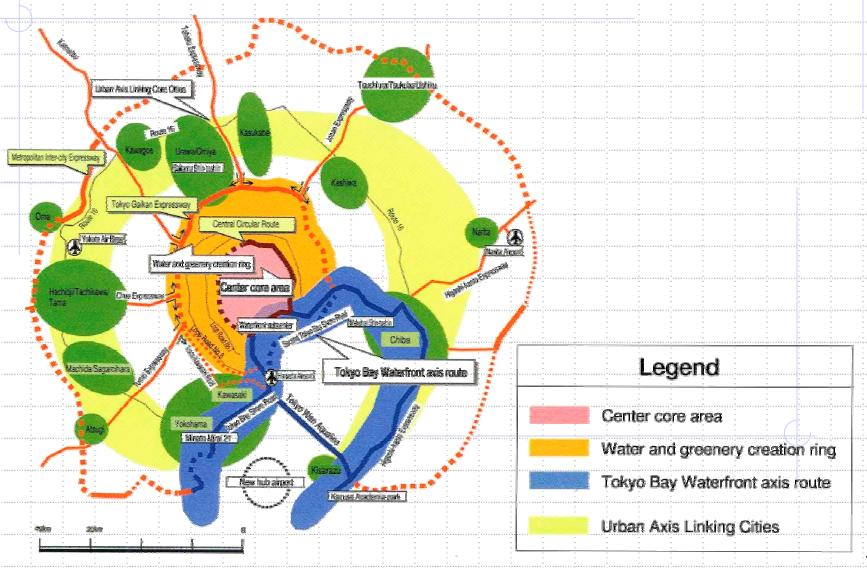
#### Zones accessible in 5 minutes walk from station



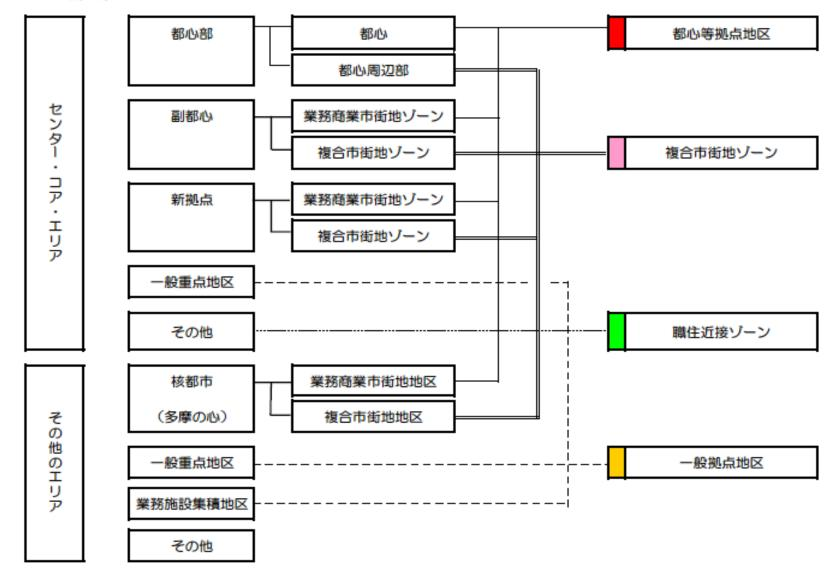
#### The main transport policies

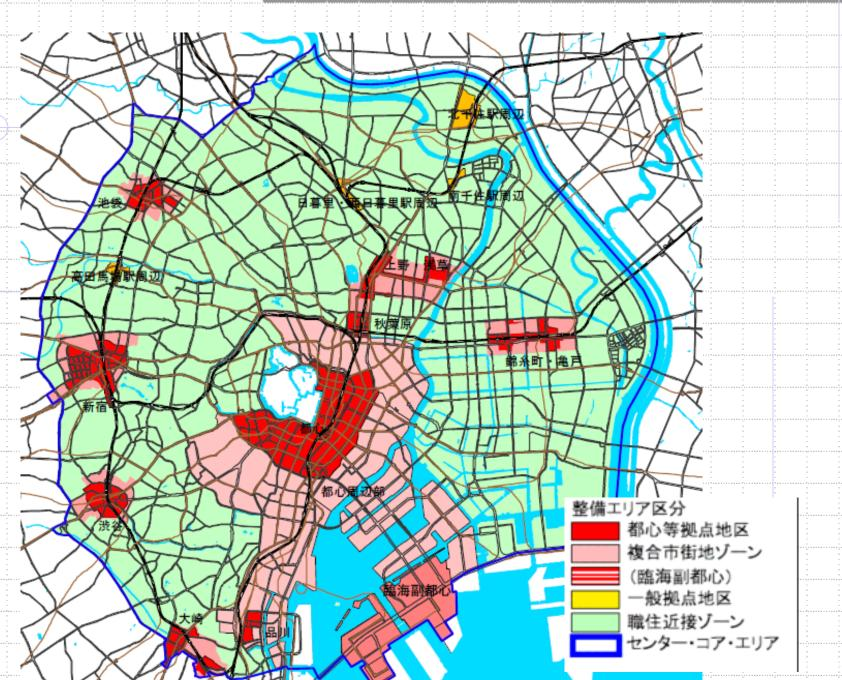
- 1)Tackling congestion on the road
  - improving arterial networks
  - introduce transportation demand management(TDM)
- 2)Improving public transport networks
  - investing in and improving the quality of public transport
  - improving bus serviceability
  - accessible and seamless public transport network
- 3)effective freight transportation in towns
- 4)response to increasing demand for air navigation

#### Future Structure of Tokyo Metropolitan Area



#### 図2-1 整備区分図







# Uniting Our Worlds

日本だから、できる。あたらしいオリンピック!

Thank you very much!