# Taipei City, Taiwan

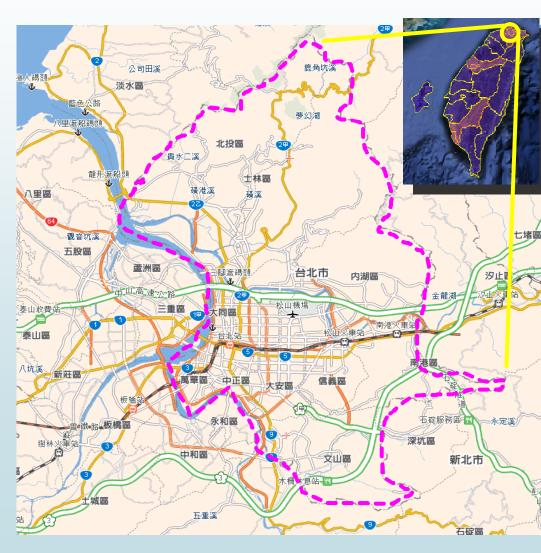
2013.10.15

### Outline

- Overview of Taipei City's traffic problem
- Major challenges & responses
- Installation State
- Operation problems & future prospects

### Outline of Taipei City

- Population:
  - ■2.68 million
- Area:
  - **■**272 km2
- Living Density:
  - **■**9,860 person/km2
- Road Area:
  - **■**20.91 million m2



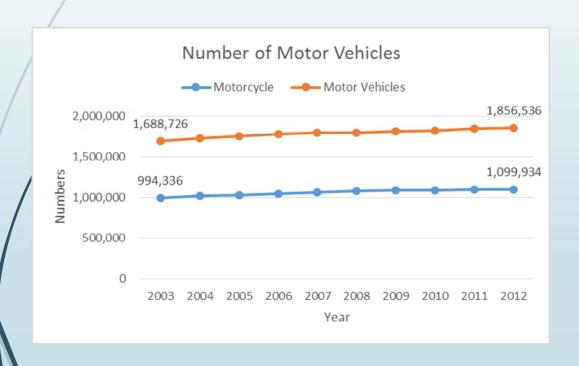
## Outline of Taipei City

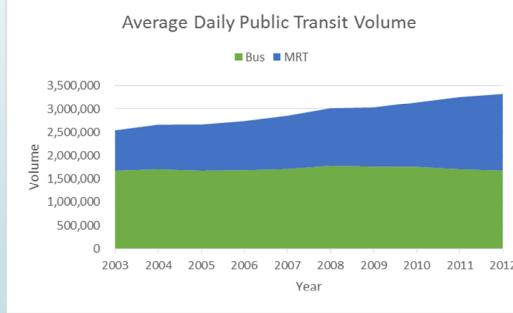
- Traffic Characteristic in Taipei
- Daily Trip
  - 7 million trips/day
- Modal Split

Modal	Rate
motorization	42%
public transit	38%
walk	14.5%
bicycle	5.5%

## Outline of Taipei City

■ Traffic Characteristic in Taipei





### Taipei City's traffic problem

- Living Density are so high
- Roads are small
- Too many motorization
- Rule violation

#### Major challenges & responses

- Fuel price is relatively cheep
  - Hard to lower motorization rate
  - Try to normalize the fuel price
- Rule violation
  - Raise the consciousness of traffic rule

### ITS development in Taipei



Traffic monitoring system CMS: 149, VD: 699, CCTV: 260



Parking lot guidance system

Display LED: 129

CMS · QR-Code car-finding service



Bus information system

Onboard Devices: 4,100, Intelligent bus stop: 779

5284( "I love bus" ) Website · Phone Inquiry



#### Multi-use of Easycard

- Senior Citizen & Handicapped Taxi Service
- YouBike

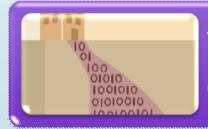
### ITS development in Taipei



Taipei City ATIS Web various kinds of traffic information



Fun Travel in Taipei various kinds of traffic information



Traffic Information Database
Open Data



Low Floor Bus & Audible Signal VIPS

### Operation problems

- What's hard...
- Try to normalize the fuel price
  - Democracy is the problem...
  - There are too many irrational & absurd politician and people...

## Future prospects

